

## India Meteorological Department (Ministry of Earth Sciences)

#### **BULLETIN NO. 58 (ARB/01/2023)**

TIME OF ISSUE: 1430 HOURS IST DATED: 13.06.2023

FROM: INDIA METEOROLOGICAL DEPARTMENT (FAX NO. 24643965/24699216/24623220)

TO: CONTROL ROOM, NDM, MINISTRY OF HOME AFFAIRS (FAX.NO. 23093750)

**CONTROL ROOM NDMA (FAX.NO. 26701729)** 

**CABINET SECRETARIAT (FAX.NO.23012284, 23018638)** 

PS TO HON'BLE MINISTER FOR S & T AND EARTH SCIENCES (FAX NO.23316745)

SECRETARY, MOES (FAX NO. 24629777)

H.Q. (INTEGRATED DEFENCE STAFF AND CDS) (FAX NO. 23005137/23005147)

**DIRECTOR GENERAL, DOORDARSHAN (23385843)** 

**DIRECTOR GENERAL, AIR (23421105, 23421219)** 

**PIB MOES (FAX NO. 23389042)** 

**UNI (FAX NO. 23355841)** 

D.G. NATIONAL DISASTER RESPONSE FORCE (NDRF) (FAX NO. 26105912, 2436 3260)

**DIRECTOR, PUNCTUALITY, INDIAN RAILWAYS (FAX NO. 23388503)** 

CHIEF SECRETARY, KERALA (FAX NO. 0471-2327176)

ADMINISTRATOR, LAKSHADWEEP ISLANDS (FAX NO. 0413-262184)

CHIEF SECRETARY, TAMILNADU (FAX NO. 044-25672304)

CHIEF SECRETARY, GOA (FAX NO. 0832-2415201)

CHIEF SECRETARY, KARNATAKA (FAX NO. 080-22258913)

CHIEF SECRETARY, MAHARASHTRA (FAX NO. 022- 22028594)

CHIEF SECRETARY, GUJARAT (FAX NO. 079-23250305)

CHIEF SECRETARY, DAMAN & DIU (FAX NO. 0260-2230775)

CHIEF SECRETARY, DADRA & NAGAR HAVELI (FAX NO. 0260-2645466)

Sub: Very Severe Cyclonic Storm "Biparjoy" (pronounced as "Biporjoy") over Northeast Arabian Sea: Cyclone Warning for Saurashtra & Kutch Coasts (Orange Message)

The Very Severe Cyclonic Storm "Biparjoy" (pronounced as "Biporjoy") over Northeast and adjoining Eastcentral Arabian Sea moved nearly northwestwards with a speed of 8 kmph during past 6-hours and lay centered at 1130 hours IST of today, the 13<sup>th</sup> June, 2023 over Northeast Arabian Sea near latitude 21.0°N and longitude 66.7°E, about 290 km west-southwest of Devbhumi Dwarka, 320 km west-southwest of Porbandar, 320 km southwest of Jakhau Port, 330 km southwest of Naliya and 440 km south of Karachi (Pakistan).

It is very likely to move nearly northwards till 13<sup>th</sup> midnight, then move north-northeastwards and cross Saurashtra & Kutch and adjoining Pakistan coasts between Mandvi (Gujarat) and Karachi (Pakistan) near Jakhau Port (Gujarat) around evening of 15<sup>th</sup> June as a very severe cyclonic storm with maximum sustained wind speed of 125-135 kmph gusting to 150 kmph.

Forecast track and intensity are given below:

Date/Time(IST)	Position	Maximum sustained surface Category of cyclonic		
, ,	(Lat. <sup>0</sup> N/ long. <sup>0</sup> E)	wind speed (Kmph)	disturbance	
13.06.23/1130	21.0/66.7	150-160 Gusting To 180	Very Severe Cyclonic Storm	
13.06.23/1730	21.4/66.6	145-155 Gusting To 170	Very Severe Cyclonic Storm	
13.06.23/2330	21.7/66.7	140-150 Gusting To 165	Very Severe Cyclonic Storm	
14.06.23/0530	22.0/67.0	135-145 Gusting To 160	Very Severe Cyclonic Storm	
14.06.23/1130	22.3/67.3	135-145 Gusting To 160	Very Severe Cyclonic Storm	
14.06.23/2330	22.7/67.7	130-140 Gusting To 155	Very Severe Cyclonic Storm	
15.06.23/1130	23.2/68.2	125-135 Gusting To 150	Very Severe Cyclonic Storm	
15.06.23/2330	23.6/68.6	105-115 Gusting To 125	Very Severe Cyclonic Storm	
16.06.23/1130	24.1/69.3	70-80 Gusting To 90	Cyclonic Storm	
16.06.23/2330	24.5/70.2	40-50 Gusting To 60	Depression	

#### (i) Heavy Rainfall warning:

- Light to moderate rainfall at many places in Kutch, Devbhumi Dwarka, Porbandar, Jamnagar, Junagarh and Rajkot districts of Saurashtra & Kutch with isolated heavy to very heavy rainfall on 13<sup>th</sup> June.
- Light to moderate rainfall at most places with heavy to very heavy rainfall and extremely heavy falls at isolated places very likely over Kutch, Devbhumi Dwarka, Porbandar, Jamnagar, Rajkot, Junagarh and Morbi districts of Saurashtra & Kutch on 14<sup>th</sup>June.
- The intensity of rainfall would increase with heavy to very heavy rainfall at a few places and extremely heavy falls at isolated places very likely over Kutch, Devbhumi Dwarka & Jamnagar and heavy to very heavy rainfall at a few places over Porbandar, Rajkot, Morbi & Junagarh districts of Gujarat and Isolated heavy to very heavy rainfall is very likely over remaining districts of Saurashtra and north Gujarat region on 15<sup>th</sup> June.
- Light to moderate rainfall at most places with heavy to extremely heavy rainfall at isolated places very likely over north Gujarat and adjoining south Rajasthan on 16<sup>th</sup> June.

#### (ii) Wind warning:

**Northeast Arabian Sea:** Gale wind speed reaching 150-160 kmph gusting to 180 kmph prevailing over the region likely to decrease becoming 125-135 kmph gusting 150 kmph by 15<sup>th</sup> morning to evening. It would weaken gradually further more thereafter becoming 45-55 kmph gusting to 65 kmph by 16<sup>th</sup> morning.

**Eastcentral Arabian Sea:** Gale wind speed reaching 150-160 kmph gusting to 180 kmph prevailing over the region likely to decrease becoming 90-100 kmph gusting to 110 kmph on 14<sup>th</sup> morning and 40-50 kmph gusting to 60 kmph on 16<sup>th</sup> morning.

Wind warning along & off Saurashtra & Kutch coasts (Kutch, Devbhumi Dwarka, Porbandar, Jamnagar, Rajkot, Junagarh and Morbi districts) including Gulf of Kutch:

- Squally wind speed reaching 50-60 kmph gusting to 70 kmph prevailing over these regions and likely to continue till 13<sup>th</sup> midnight.
- It would increase becoming Gale wind speed reaching 65-75 kmph gusting to 85 kmph from 14<sup>th</sup> June morning along & off Porbandar & Devbhoomi Dwarka district coasts.
- It would become 125-135 kmph gusting to 150 kmph from 15<sup>th</sup> morning for subsequent 12 hours along & off Kutch, Devbhumi Dwarka, Porbandar, Jamnagar, Rajkot, Junagarh and Morbi districts. Thereafter it would decrease gradually becoming 45-55 kmph gusting to 65 kmph over north Gujarat and adjoining south Rajasthan from 16<sup>th</sup> morning to evening.
- Squally wind speed reaching 55-65 kmph gusting to 75 kmph very likely to prevail along & off remaining districts of Saurashtra coast on 14<sup>th</sup> & 15<sup>th</sup> June and 30-40 kmph gusting to 50 kmph during 16<sup>th</sup> morning to evening.

### (iii) Sea condition

Sea condition will be phenomenal over northeast and adjoining eastcentral Arabian Sea till 15<sup>th</sup> evening and rough to very rough over adjoining northwest Arabian Sea and rest parts of eastcentral Arabian Sea during the same period.

### Along & off Saurashtra& Kutch coasts:

Sea condition is likely to be rough to very rough till 14<sup>th</sup> morning and high to phenomenal thereafter till 15<sup>th</sup> June evening and would improve thereafter.

#### (iv) Storm Surge Warning (Kutch, Devbhumi Dwarka, Porbandar, Jamnagarh and Morbi districts)

Storm surge of about 2 -3 m above the astronomical tide is likely to inundate the low lying areas of above districts during the time of landfall. The astronomical tides along these districts could be upto 3-6 meters in different places.

## (v) Damage expected over Kutch, Devbhumi Dwarka, Porbandar, Jamnagar, Morbi & Junagarh & Rajkot districts of Gujarat on 15<sup>th</sup> June:

- ➤ Total destruction of thatched houses/ extensive damage to kutcha houses. Some damage to Pucca houses.
- ➤ Potential threat from flying objects.
- ➤ Bending/ uprooting of power and communication poles.
- ➤ Major damage to Kutcha and Pucca roads. Flooding of escape routes. Disruption of railways, overhead power lines and signalling systems.
- ➤ Widespread damage to standing crops, plantations, orchards, falling of green coconuts and tearing of palm fronds. Blowing down of bushy trees like mango.
- > Small boats, country crafts may get detached from moorings.
- ➤ Visibility severely affected due to salt spray.

## (vi) Fishermen Warning & Action Suggested (Kutch, Devbhumi Dwarka, Porbandar, Jamnagar, Rajkot, Junagarh and Morbi districts) and for Offshore & Onshore Industries (Graphics Attached):

- Total suspension of fishing operations over
  - o Eastcentral and adjoining Westcentral Arabian Sea till 15<sup>th</sup> June.
  - o Northeast Arabian Sea during 13<sup>th</sup> -15<sup>th</sup> June
- Those out at sea are advised to return to coast.
- > Judicious regulation of offshore and onshore activities.
- Ports along the west coast of India may take necessary precautions.
- Naval base operations may maintain necessary precautions.
- Movement in motor boats and small ships all & off these coasts to be avoided.
- Mobilise evacuation from coastal areas of Saurashtra and Kutch (Kutch, Devbhumi Dwarka, Porbandar, Jamnagar, Rajkot, Junagarh and Morbi districts).
- > Judicious regulation of rail and road traffic.
- > People in affected areas to remain indoors.
- > Tourism activities may be restricted over these areas.
- Preparatory actions before the cyclones.

The system is under continuous surveillance and the next message will be issued at 1730 hours IST of today, the 13<sup>th</sup> June, 2023.

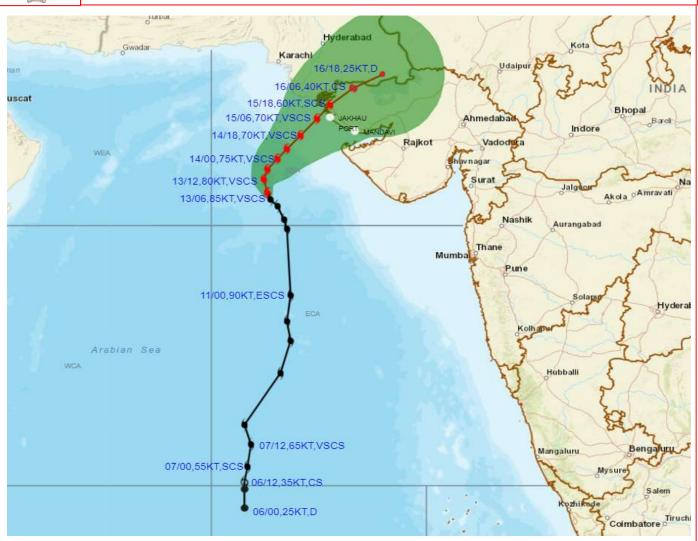
(Ananda Kumar Das) Scientist F, Cyclone Warning Division, New Delhi

Copy to: ACWC Kolkata/ ACWC Chennai/ CWC Bhubaneswar/CWCVisakhapatnam/CWC Ahmedabad/ MO Port Blair/MC Raipur/MC Bhopal/MC Hyderabad/RMC Nagpur

*LEGEND*: **Heavy Rainfall**: 64.5 to 115.5mm, **Very Heavy Rainfall**: 115.6 to 204.4mm **Most Places**: more than 76% of total stations, **Isolated Places**: Less than 25% of total



OBSERVED AND FORECAST TRACK ALONGWITH CONE OF UNCERTAINITY OF VERY SEVERE CYCLONIC STORM "BIPARJOY" OVER NORTHEAST ARABIAN SEA BASED ON 0600 UTC (1130 IST) OF 13<sup>TH</sup> JUNE 2023.



DATE/TIME IN UTC IST=UTC + 0530

L: LOW PRESSURE AREA

WML: WELL MARKED LOW PRESSURE AREA

D: DEPRESSION (17-27 KT)

DD: DEEP DEPRESSION (28-33 KT) CS: CYCLONIC STORM (34-47 KT)

SCS: SEVERE CYCLONIC STORM (48-63KT)

VSCS: VERY SEVERE CYCLONIC STORM (64-89 KT)

ESCS: EXTREMELY SEVERE CYCLONIC STORM (90-119 KT)

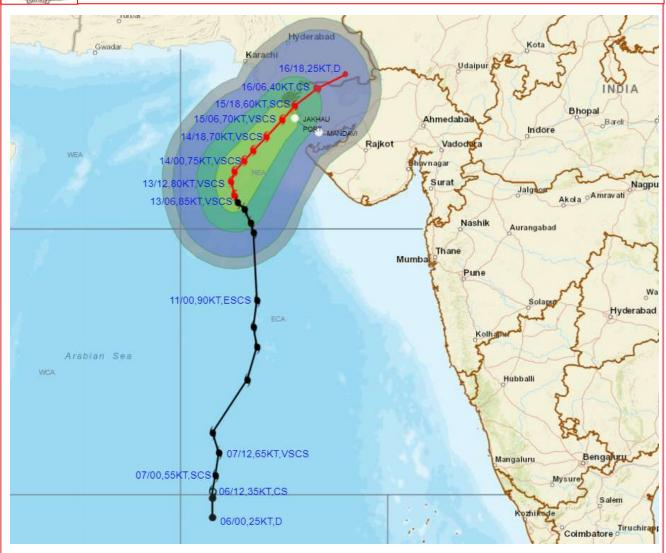
SuCS: SUPER CYCLONIC STORM € 120 KT)



Forecast	DISTANCE(KM) AND DIRECTION FROM STATIONS				
Date and Time	PORBANDAR	DWARKA	JAKHAU PORT	NALIYA	KARACHI AIRPORT
14.06.23/0600	250, WNW	180, W	160, SW	190, SW	280, S
15.06.23/0600	230, NW	130, NW	50, W	70, W	220, SSE
16.06.23/0600	280, N	190, N	120, NE	110, NNE	240, ESE



OBSERVED AND FORECAST TRACK ALONGWITH QUADRANT WIND DISTRIBUTION OF VERY SEVERE CYCLONIC STORM "BIPARJOY" OVER NORTHEAST ARABIAN SEA BASED ON 0600 UTC (1130 IST) OF 13<sup>TH</sup> JUNE 2023.



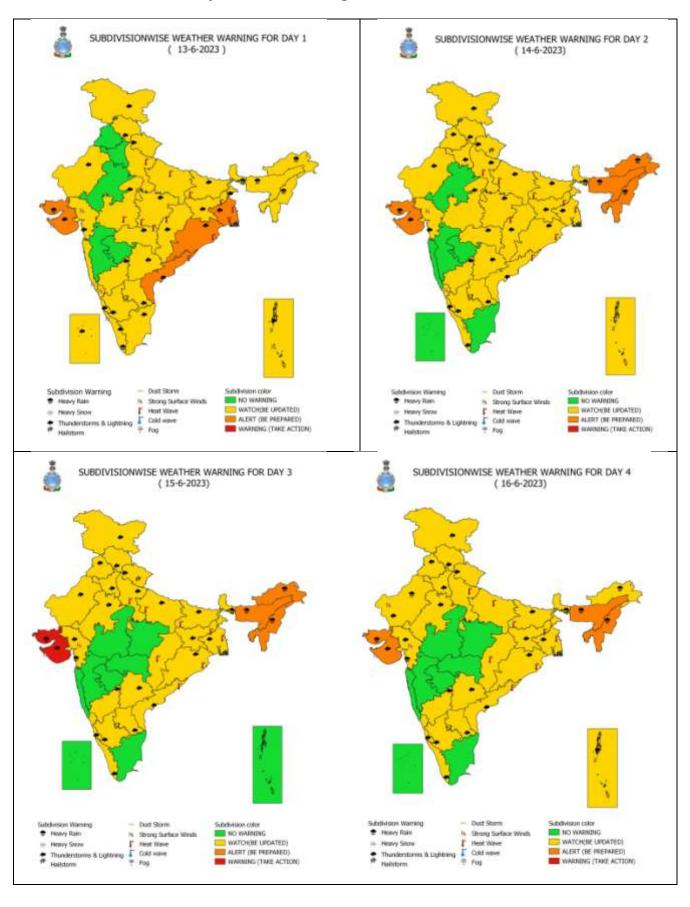
DATE/TIME IN UTC
IST=UTC + 0530
L: LOW PRESSURE AREA
WML: WELL MARKED LOW PRESSURE AREA
D: DEPRESSION (17-27 KT)
DD: DEEP DEPRESSION (28-33 KT)
CS: CYCLONIC STORM (34-47 KT)
SCS: SEVERE CYCLONIC STORM (48-63KT)
VSCS: VERY SEVERE CYCLONIC STORM (64-89 KT)
ESCS: EXTREMELY SEVERE CYCLONIC STORM (90-119 KT)

SuCS: SUPER CYCLONIC STORM (≥ 120 KT)

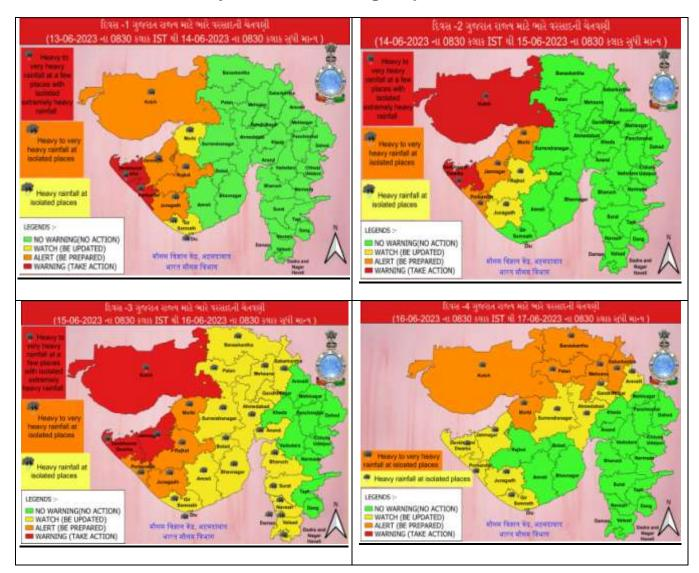
<ul> <li>LESS THAN 34 KT</li> </ul>
6 34-47 KT
≥ 48 KT
OBSERVED TRACK
FORECAST TRACK
CONE OF UNCERTAINTY
AREA OF MAXIMUM SUSTAINED WIND SPEED:
28-33 KT (52-61 KMPH)
34.49 KT (62.91 KMPH)
50-63 KT (92-117 KMPH)
≥ 64 KT (≥118 KMPH)

IMPACT OVER THE SEA				
ISW (knot/kmph)	Impact	Action		
28-33 (52-61)	Very rough seas	Total suspension of fishing operations		
34-49 (62-91)	High to very high seas	Total suspension of fishing operations		
50-63 (92-117)	Very high seas	Total suspension of fishing operations		
≥ 64 (≥118)	Phenomenal	Total suspension of fishing operations		

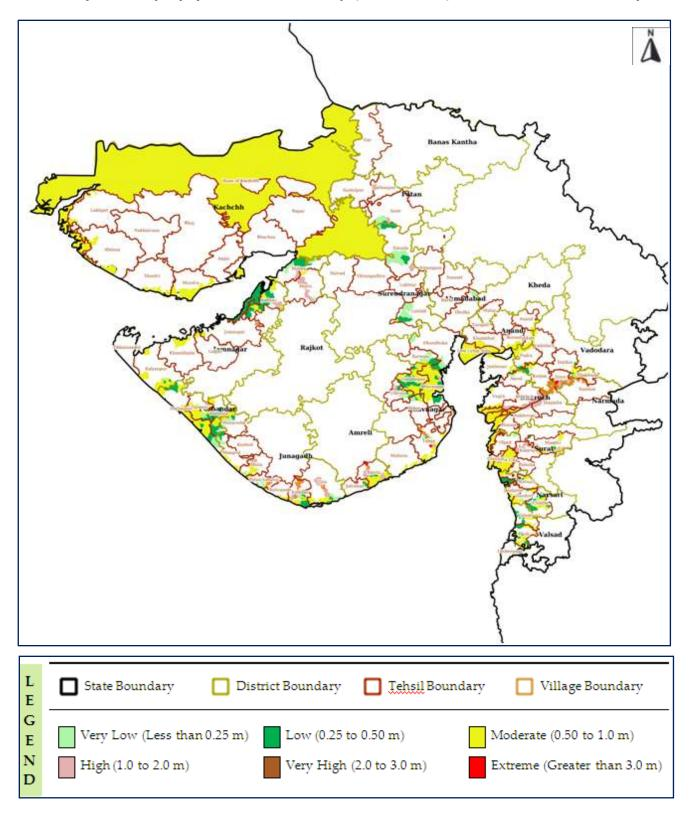
### All India Heavy Rainfall Warning for 14<sup>th</sup> to 16<sup>th</sup> June 2023



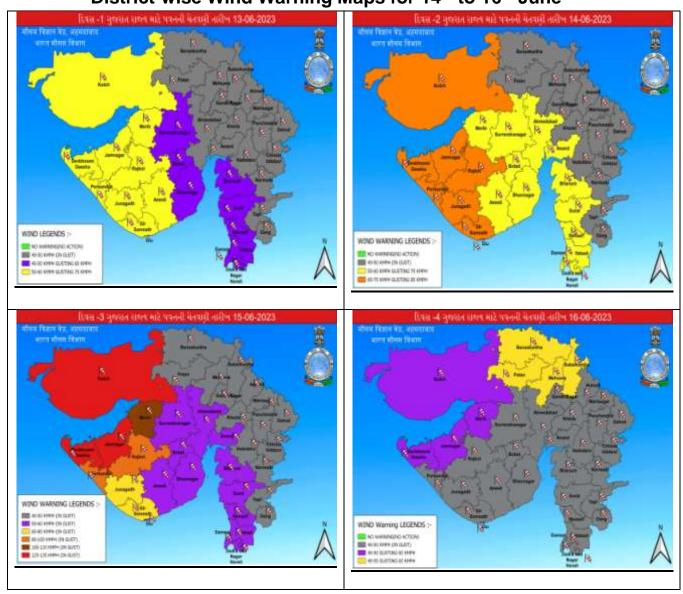
### District-wise Heavy Rainfall Warning Maps for 14th to 16th June



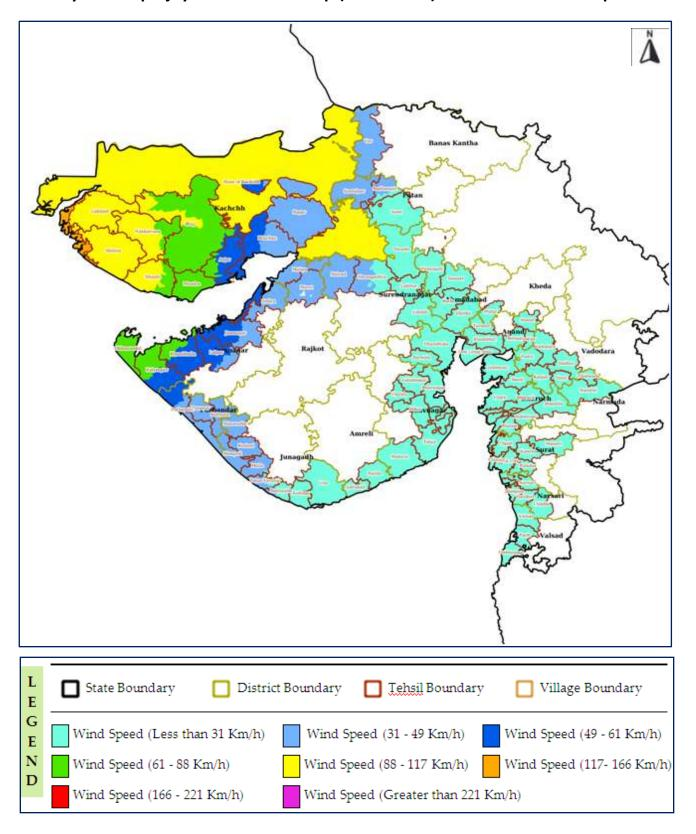
### Cyclone Biparjoy Flood Hazard Map (Tehsil-wise) on 15<sup>th</sup> June – Flood Depth



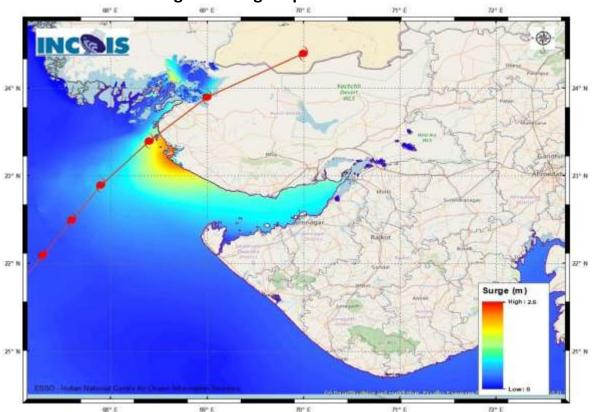
## District-wise Wind Warning Maps for 14<sup>th</sup> to 16<sup>th</sup> June



### Cyclone Biparjoy Wind Hazard Map (Tehsil-wise) on 15<sup>th</sup> June - Wind Speeds



# Storm Surge Warning Map based on Forecast Track



Astronomical Tide on 15 <sup>th</sup> June 2023					
Station	Time (IST)	Height (m)			
Porbandar	09:37	2.61			
Navlakhi	13:38	7.54			
OKHA	11:36	3.74			
DEENDAYAL PORT (KANDLA)	13:02	6.79			

